# Assimilation of all-sky AMSU-A and ABI/AHI radiances with Global JEDI-MPAS

Zhiquan (Jake) Liu

With contributions from JJ Guerrette, Junmei Ban, BJ Jung, Chris Snyder

National Center for Atmospheric Research





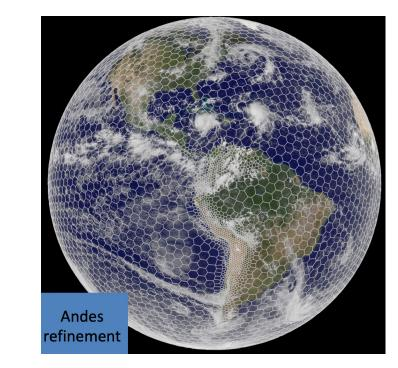
## https://www.jcsda.org/jedi-mpas

JEDI-MPAS 1.0.0

JEDI-MPAS is a multi-component software package that provides everything that is needed to run data assimilation applications for the atmospheric core of the Model for Prediction Across Scales (MPAS). The National Center for Atmospheric Research (NCAR) and the JEDI core team jointly develop JEDI-MPAS.

MPAS is a collaborative project for developing atmosphere, ocean and other earth-system simulation components for use in climate, regional climate and weather studies, whose primary development partners are Los Alamos National Laboratory and NCAR. The atmospheric core of MPAS solves the fully compressible nonhydrostatic equations of fluid motion on an MPAS unstructured Voronoi mesh and offers a subset of the Advanced Research WRF physical parameterizations. MPAS is used at NCAR for research into Earth-System predictability, spanning both weather and climate.

JEDI-MPAS employs MPAS's native meshes, including regional and variable-resolution meshes, and performs I/O with native MPAS-A files.



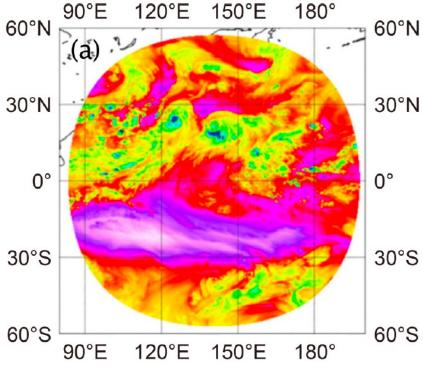
<b>Version</b> 1.0.0	<b>Download</b> Code	Quick Start - Tutorials Build and Test JEDI-MPAS	<b>Support</b> Documentation	<b>Date</b> 2021-09-24
Release Notes		Simulating Observations with a JEDI-MPAS Application	Forums	
		Running the JEDI-MPAS Variational Application		

GEOS
MOM6
CICES
MPAS
LFRic
NEPTUNE

SABER
RTTOV
RTTOV
CRTM
CRTM
LIDDA

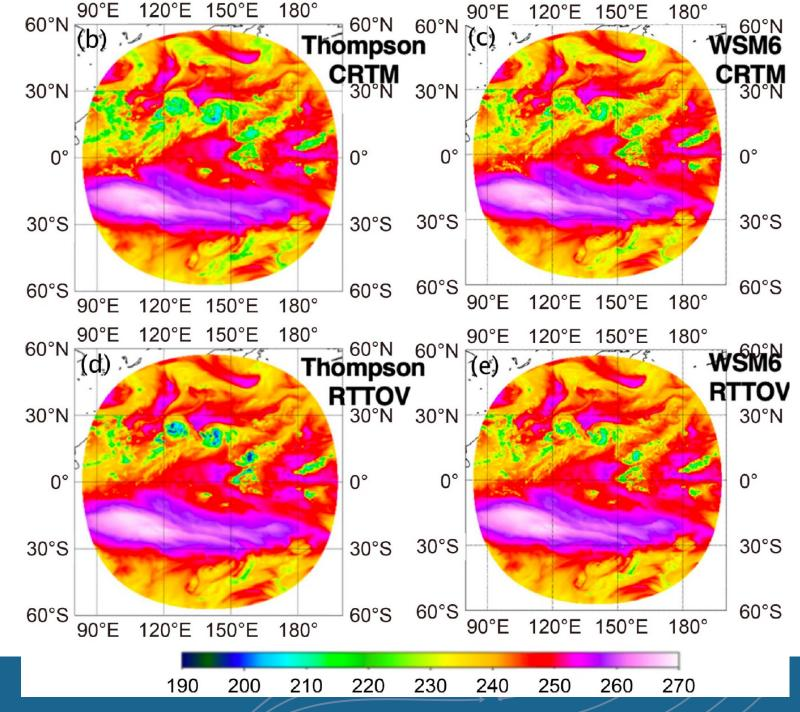
JEDI: Joint Effort for Data assimilation Integration





AHI channel 9 observed and simulated brightness temperature using CRTM and RTTOV with a 6-h MPAS model forecast using Thompson and WSM6 microphysics scheme, respectively.

Valid time of simulations is 1200 UTC on 8 August 2019.



## Three 6-hourly 3DEnVar cycling experiments

#### clrama

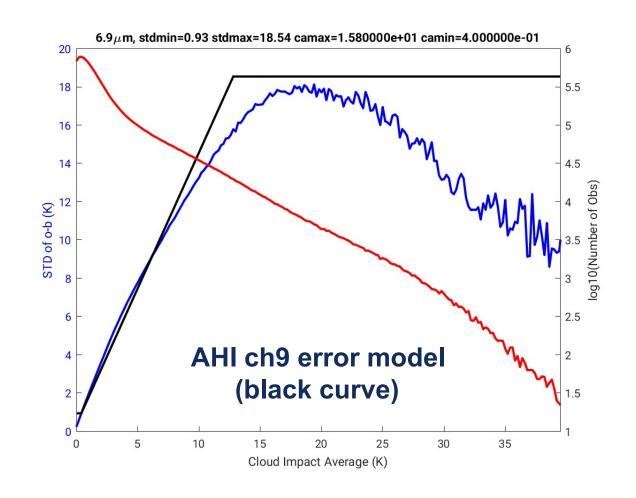
Assimilate radiosonde, aircraft, GNSSRO,
 AMVs, Ps, clear-sky AMSU-A (ch 5-9) from 6 satellites

#### cldama

- Add over-water all-sky AMSU-A ch 1-4 & 15
   from 5 satellites above clrama
- All-sky error model: Zhu et al. (2016), cloud liquid water path as cloud predictor
- Zhu et al. (2016): no precipitating cloudy DA
- JEDI-MPAS: real all-sky approach

#### abiahi

- Add superobed (15x15) all-sky G16-ABI & H8-AHI ch 8-10 above clrama
- All-sky error model: Okamoto et al. (2014)

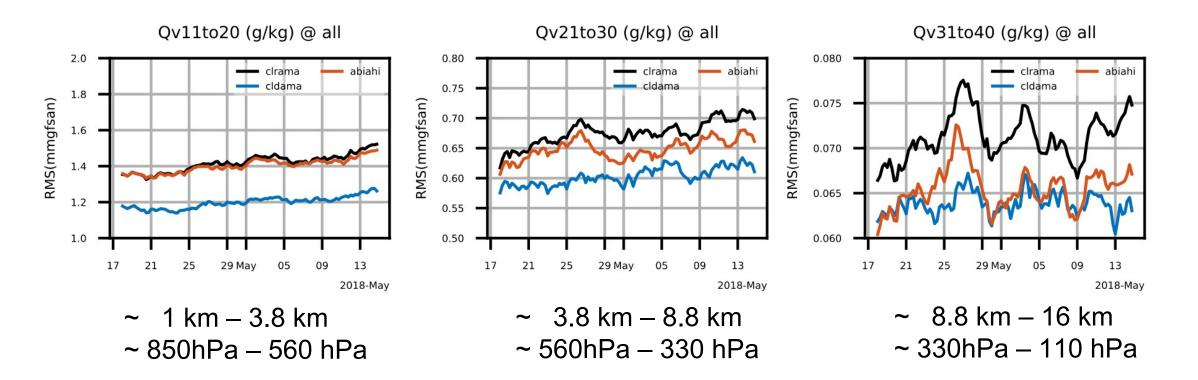


#### **Common settings for all experiments**

- Cycling period: 00 UTC 15 April 18 UTC 14 May, 2018
- Dual-resolution 3DEnVar: 30km analysis, 60km ensemble input (6-h MPAS forecast from 20-member GEFS analysis). 55 vertical levels, model top @30km
- Localization scale: 1200km in horizontal, 6km in vertical
- WSM6 5 hydrometeors (liquid water, ice, rain, snow, graupel) as part of analysis variables
- CRTM as radiance operator
- 10-day free forecast at each 0000 UTC from 04/18, 2018, after 3-day cycling

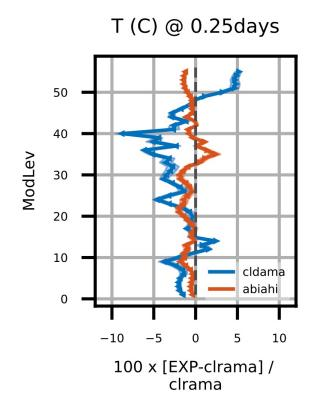
## RMSE of Cycling Background w.r.t. GFS analysis

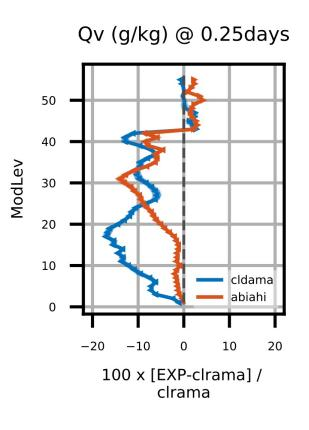
## Specific humidity at different layers

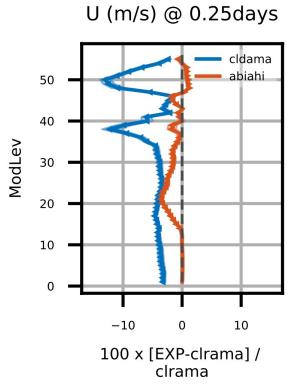


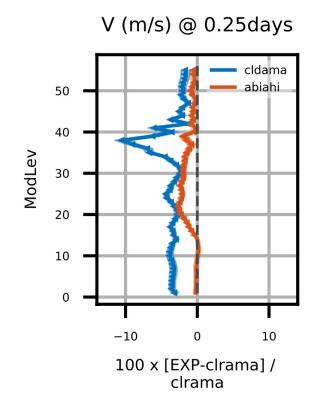
## Relative RMSE reduction of Cycling Background w.r.t. GFS analysis

#### 'clrama' as benchmark

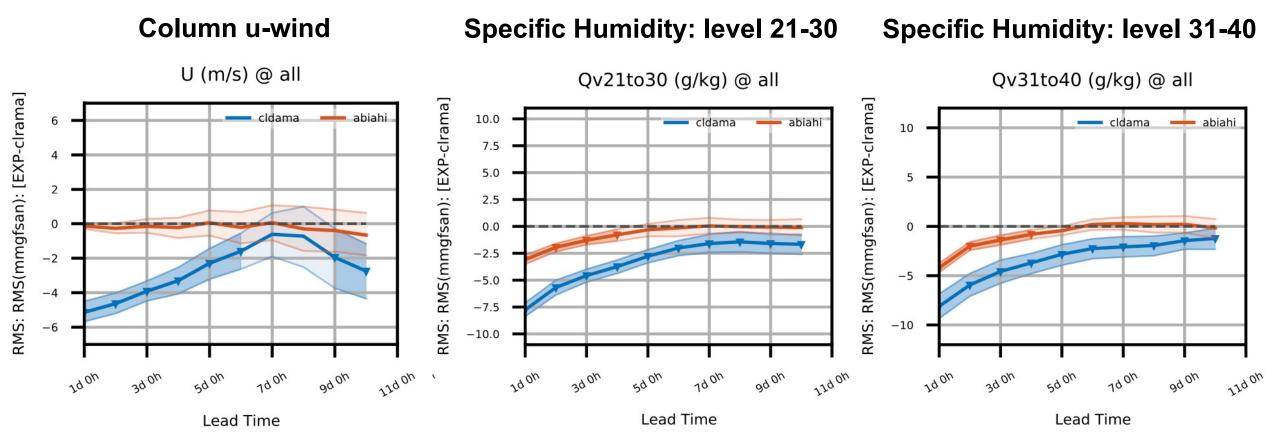






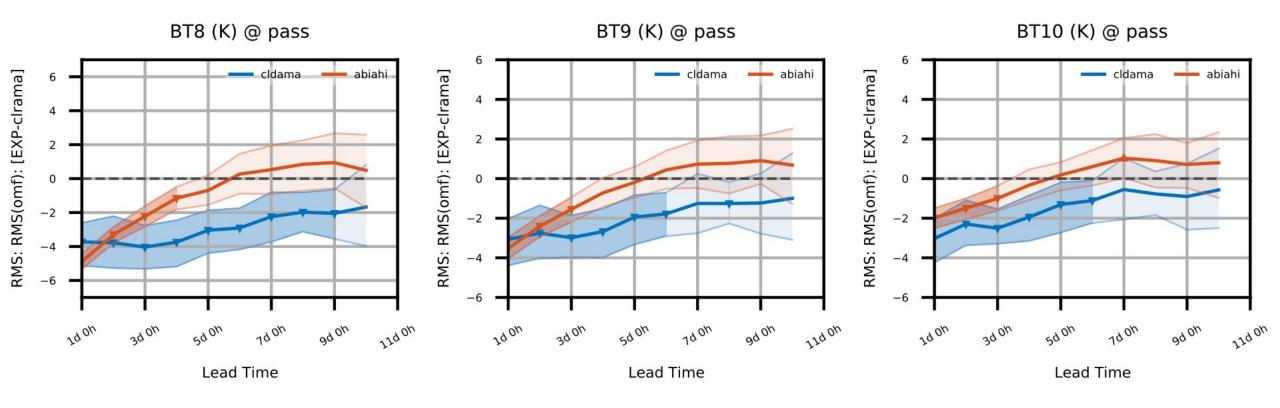


## Relative RMSE reduction of 1-10-day forecasts w.r.t. GFS analysis

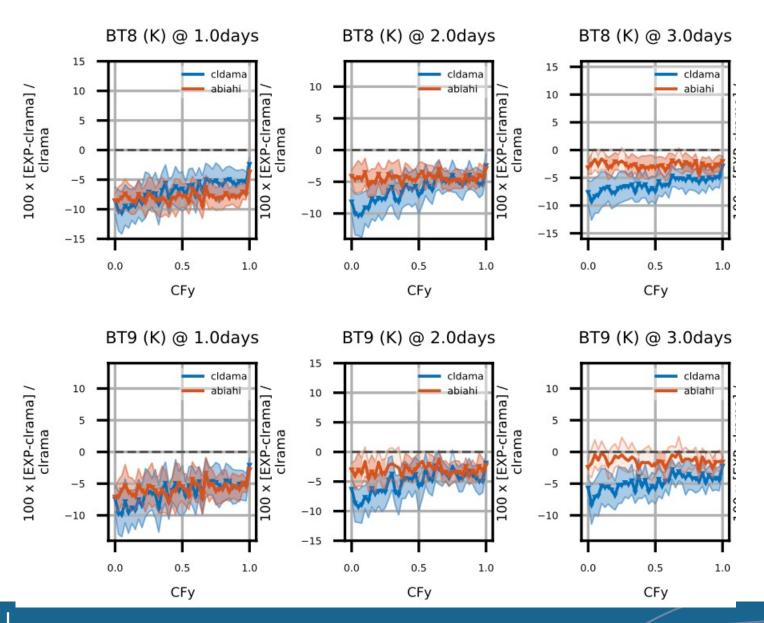


#### Relative RMSE reduction of 1-10-day FC w.r.t. AHI radiances: 3 WV ch

### over all superobed pixels

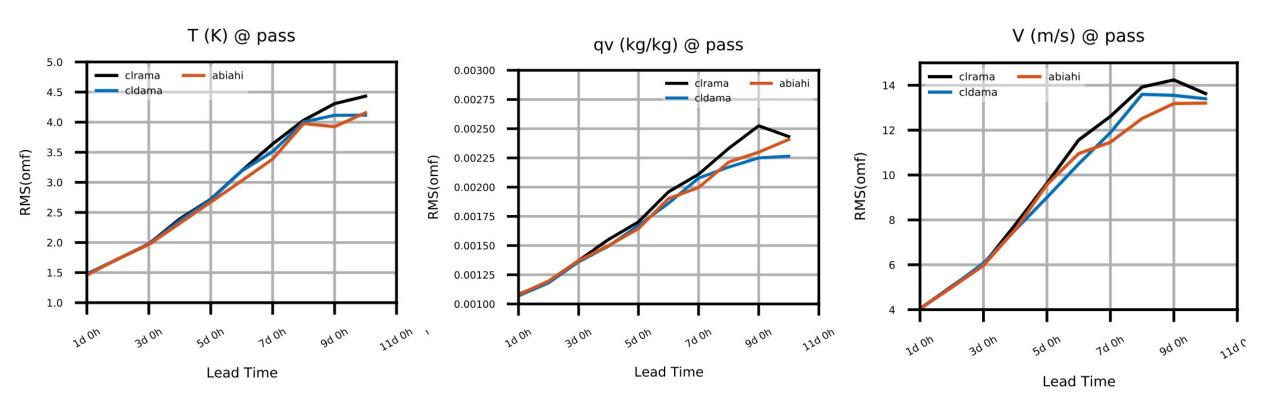


## Relative RMSE reduction of 1-3-day FC w.r.t. AHI radiances

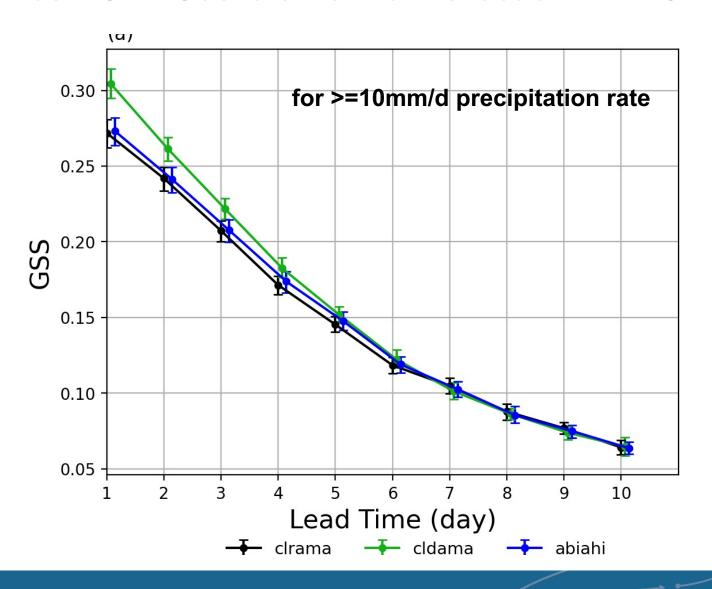


CFy: cloud fraction for superobed ABI pixels

## RMSE of 1-10-day FC w.r.t. aircraft obs



#### Gilbert Skill Score of rainfall forecast w.r.t. CMORPH



# **Concluding Remarks**

- Consistent positive impact from all-sky AMSU-A and ABI/AHI DA demonstrated with the newly-developed JEDI-MPAS DA system, with an overall larger impact from all-sky AMSU-A
- JEDI-MPAS publicly available, great potential for operational and research use
- Interested in integrating EarthCare Simulator (or expand CRTM or RTTOV)
  into JEDI and exploring data for model evaluation and DA